
Reservoir monitoring with array electromagnetics



Products used:

KMS 820 array receiver KMS-5100 transmitter Sensor options:

Induction coils
Fluxgate magnetometers
Electrodes
Geophones
Accelerometers
Shallow borehole EM (3C)
Shallow 3C geophones

Monitoring benefits

KMS Technologies provides equipment and services (from consulting to monitoring support) for Full Field reservoir monitoring for onshore and offshore application including borehole sensors (permanent and semi-permanent).

Our target market is the **oil and geothermal reservoirs** from 100 m to 6 km below the surface.

Benefits:

- Monitor flood front (steam, water, and CO₂)
- Image hot/cold section of reservoir
- Predict water break through
- Monitor caprock integrity (oil & shale gas)
- Monitor attic oil/water

Proposed workflow

The monitoring technology is based on KMS Technologies patent portfolio, hardware (land, marine, and borehole) and experience of more than 20 years. We usually identify with the client the reservoir issues and if monitoring can solve it. If so, we carry out feasibility and proposed a work program specific for the reservoir including all specific field conditions. This may include surface, borehole and or marine measurements or a combination thereof. Due to our extensive sensor portfolio, we can monitor any type (conductive/steam or resistive/oil target).



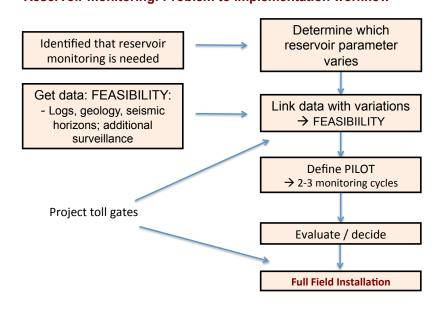
KMS Technologies

KJT Enterprises Inc. 6420 Richmond Ave., Suite 610 Houston, TX 77057 USA

Tel: +1.713.532.8144

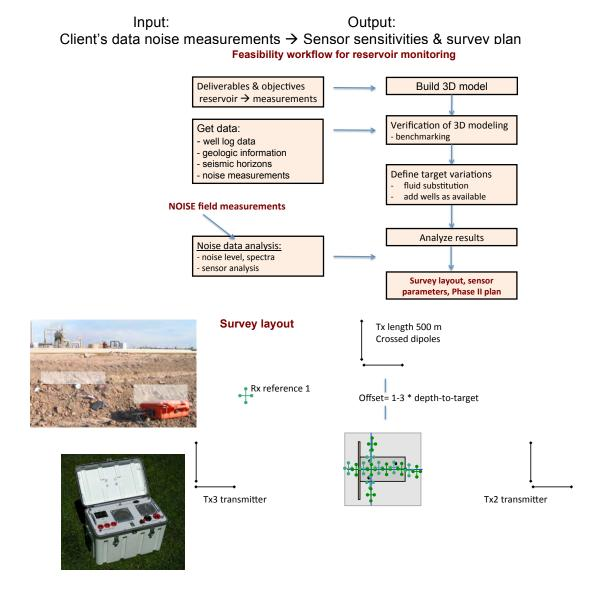
Email: info@KMSTechnologies.com www.KMSTechnologies.com

Reservoir monitoring: Problem to implementation workflow



Feasibility workflow

Feasibility uses client data, noise measurements and 3D modeling to determine the exact monitoring parameters and verify that the parameter changes can be measured and resolve in the data.



References/ Patents

Strack, K.-M., 2004, Surface and borehole integrated electromagnetic apparatus to determine reservoir fluid properties, US 06739165. Strack, K.M., L.A. Thomsen, and H. Rueter, 2007, Method for acquiring transient electromagnetic survey data, US 07203599.

Strack, K.M., and Aziz, A.A., 2012, Full Field Array_ElectroMagnetics_for hydrocarbon reservoir exploration and monitoring, Geohorizons, Special Issue on Shale Gas, 18, 32-43.

We carried out feasibilities in North and South America, Middle East, Asia, and Europe. We are preparing another pilot in an Asian country.

©2014 KJT Enterprises Inc. V 1.1